PNSN 2011-2012

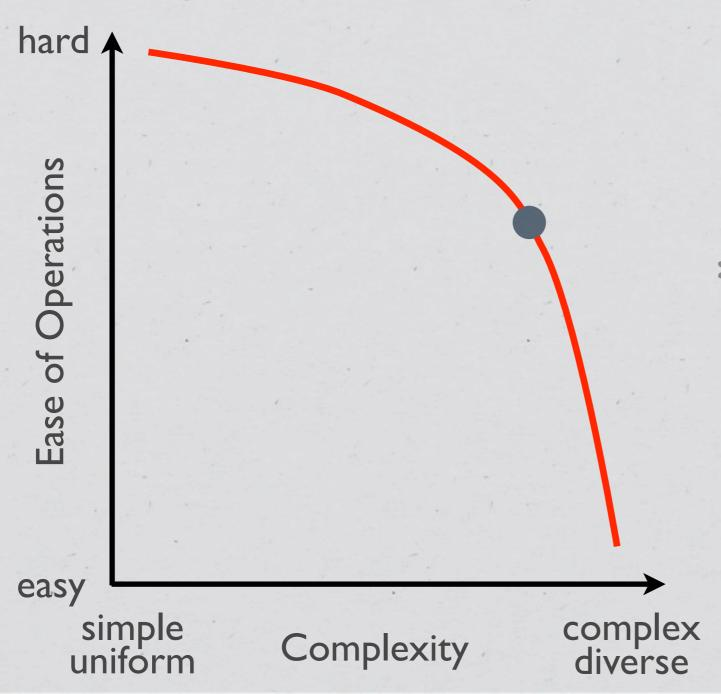
Regional Advisory Committee, 1 May, 2012

* * * *

Outline

- * ARRA network improvements
- * AQMS adoption
- * www.pnsn.org update
- * Hanford developments
- * BPA telemetry changes
- * NetQuakes & NetQuakes Portland
- * Seattle Liquefaction Array

Tradeoff-Minimizing Network Risk



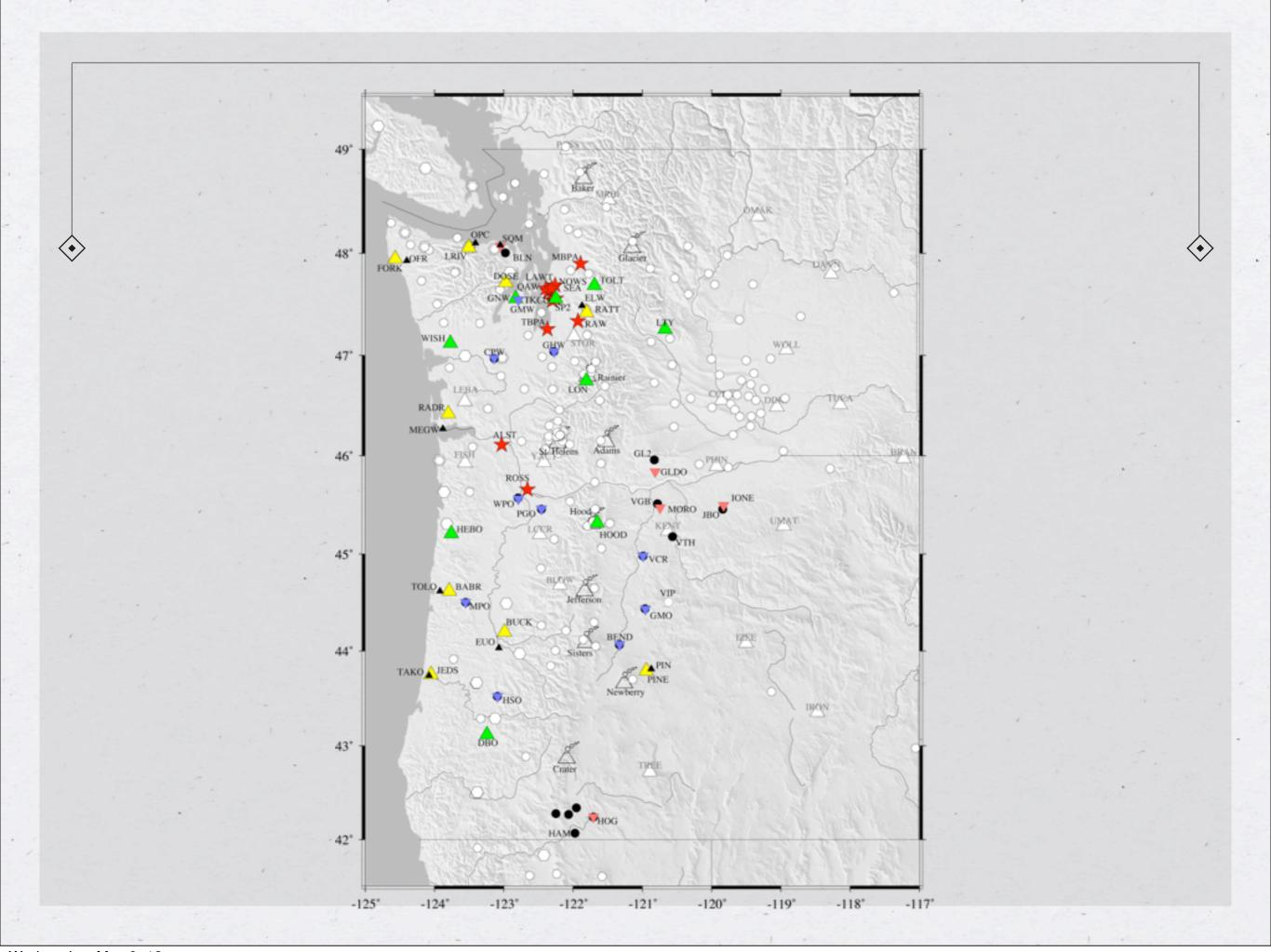
* And maximizing network robustness and usefulness....

The Rules...

- * Do not stop production system.
- * Maintain continuity.
- * Remain technologically current.
- * Prepare for the unknown.

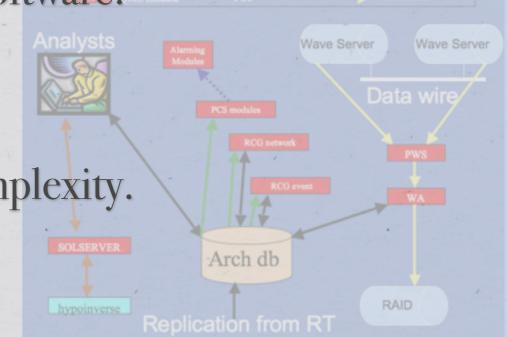
ARRA network improvements

- ♦ * Completed 30 September, 2011
 - * 43 seismic upgrades
 - * 18 broadband stations: 30 →120 s + RT130; 9 new vaults
 - ***** 10 strong motion stations: IDS → RT130SM
 - 15 analog short periods: → 4-channel "Basalt", full digital.
 (note all episensors must be replaced...)
 - * 4 telemetry node upgrades. (new wiring, tower work)
 - * 20 NetQuakes strong motion recorders.



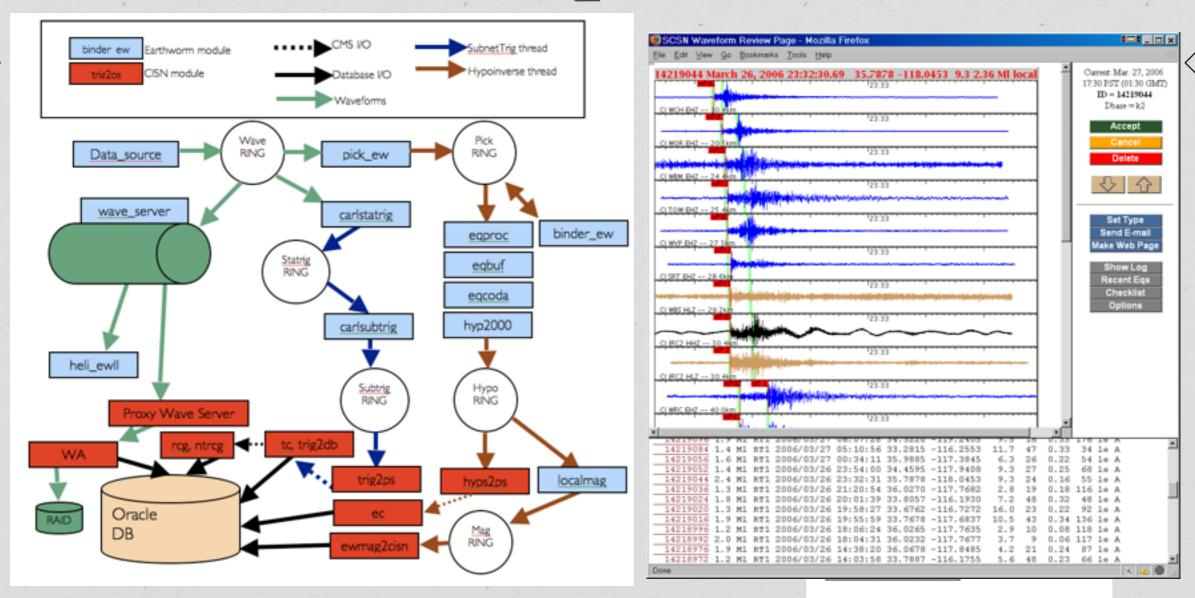
AQMS* Adoption

- * In production mode on 1 January, 2012.
 - ❖ 1st RSN outside of Calif. (and USGS).
 - * Entirely alters processing system.
 - * Necessitates new hardware as well as software.
 - * Still sweating many details.
 - Presents many opportunities, adds complexity.



*ANSS Quake Management System

Not a Simplification

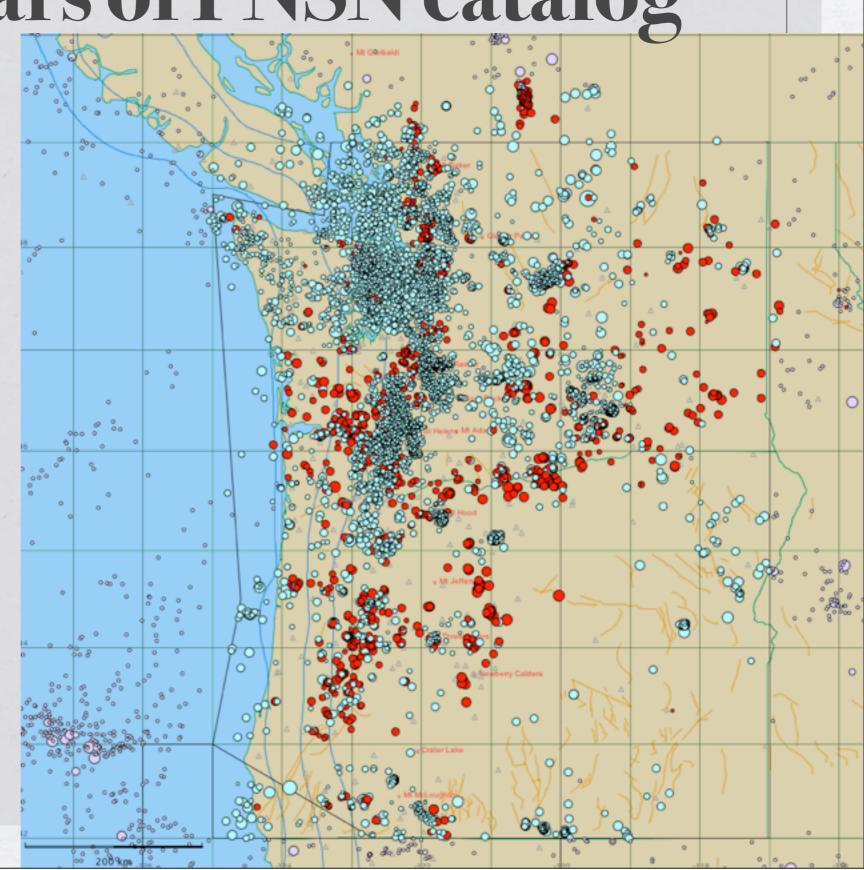


* But a much-needed modernization to "flatten" operations across ANSS

Past 5 years of PNSN catalog



* "Peacetime" rate



www.pnsn.org update

- * Timing linked to AQMS production schedule.
 - * A "soft rollout"...
- * Modern, "administerable" via simple CMS GUI.
- * Scaleable, strong use of caching for common pages.
- * Focus on useful, engaging, accurate, information.
- * Interaction via social media.
- * Frequent updates.
- * Strong use of analytics to guide development.



Search



Home

Earthquakes

Tremor

Volcano Seismicity

Seismograms

PNSN Data & Products

Network

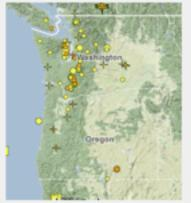
Outreach and Discovery

News

Seismo Blog

About

Recent Earthquakes



Recent natural and manmade seismic activity Click figure for details.

Quakes Near Volcanoes

Volcano		Last Month	Average Month
Mount Baker	0	0	0
Glacier Peak	0	0	0
Mount Rainler	0	0	3
Mount Adams	0	0	0
Mount St. Helens	12	24	22
Mount Hood	0	0	0
Mount Jefferson	0	0	0
Three Sisters	0	0	0
Newberry	0	2	0
Crater Lake	0	0	0

The number of earthquakes located at each major Cascade volcano. The average shown is the median number at each volcano for the past 4 decades. Bold letters indicate morethan-average seismicity in the past month.

Seattle Sea Wall earthquake fix gets cheaper

Posted by J. Vidale, 04/24/2012

Seattle Times Improved techniques lighten latest cost estimate, cater to



Bellingham faults and paleoquakes seen more dearly

Posted by J. Vidale, 04/23/2012

News Tribune New mapping with LIDAR and trenchino illuminates earthquake

Quick Links ▼

Recent Earthquakes

Report an earthquake

Notable earthquakes

IJB Music

Notes

Photos

1

Questions

Rriends on Chat

Seismograms

Tremor Map

Contact us

Donate

Latest Seismo Blog Posts

Earthquake hazards forum at UW on April 25th, 2012 from 4:00-6:30

April 17, 2012 by Bill Steele

Please attend a public forum on Advances in Pacific Northwest Earthquake Hazard Understanding and Earthquake Early Warning, sponsored by the PNSN and CREW. It will be held at the University of Washington in Johnson Hall, Room 102 on April 25th, from 4:00 to 6:30 PM.

Read More >>

Seattle City Council presented with earthquake risk update


by John Vidale

Latest results tweak estimates of seismic risk a variety of ways. New science is redistributing the risk to more specific dangers, and may raise the estimate of danger from the coastal M9. The final new maps will not take effect for several years.

Read More >>

The PNSN reduces risk within the states of Washington and Oregon by

- · monitoring ground motions within the region in order to better understand earthquake and volcano hazards and their impacts on the physical, economic, political, and social environment,
- providing the most accurate information about earthquakes and volcanoes as rapidly as possible to public officials, the public, and for education, and
- · advocating comprehensive and cost-effective measures for reducing the harmful effects of earthquakes and volcanoes.



< 1 2 3 4 5 6 7 8 9 ≥

Current Site Info ESS UW USGS ANSS

Blog Did you feel it? Donate



hough im not sure....meet someone with a boat if

Charlene Emerson I live over in Eastern Washington, so I'm not real sure, but I think you have a higher risk of liquifaction in the Pioneer Square area of Seattle where it's all fill from the fire back in the 1800s than you do on Mercer Island. I'd hate to be on I-5 through Seattle during an earthquake, or under any of the overpasses.

pohn Vidale No quakes are particularly due – rather there are several faults that could go any time, but have fairly long recurrence intervals, so the chances any given year are small. The I-90 landing on the Eastside is a bit problematic in the large earthquake due to soft soils. I'm not sure of other Mercer problems – I'm not an engineer.

Charlene Emerson I've lived in Washington since 1967, and it still takes me a second to realize when someone in Seattle talks about "the eastside" they don't mean any further east

about an hour ago - Like

about an hour ago - Like

Earthquake Report

Magnitude: 2.2

Sat April 14, 2012 09:11AM (PDT)

Event Id:

60409096

Overview Maps Technical Data

Waveforms

Version #3: This report supersedes any earlier report of this event

This event has been reviewed by a seismologist

Magnitude: 2.2 MI

Time: Sat April 14, 2012 09:11AM (PDT)

Sat April 14, 2012 16:11 (GMT)

Distance From: 12.2 km (7.6 mi) S (181. azimuth) from Eatonville, WA

22.2 km (13.8 mi) N (1. azimuth) from Morton, WA

52.9 km (32.9 mi) E (85. azimuth) from Centralia, WA

Coordinates: 46.758, -122.2681667

Depth: 18.68 Km (11.39 miles)

Location Quality: Excellent

Event Id: 60409096

Horizontal Uncertainty: 0.24 Km

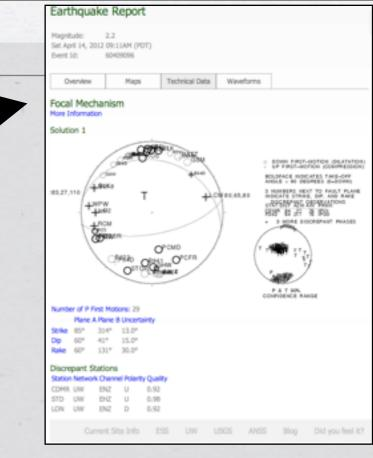
Depth Uncertainty: 0.74 Km

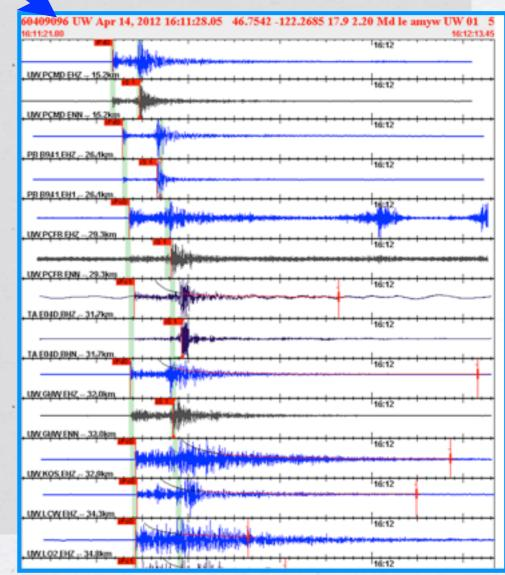
Azimuthal Gap: 57.0 deg

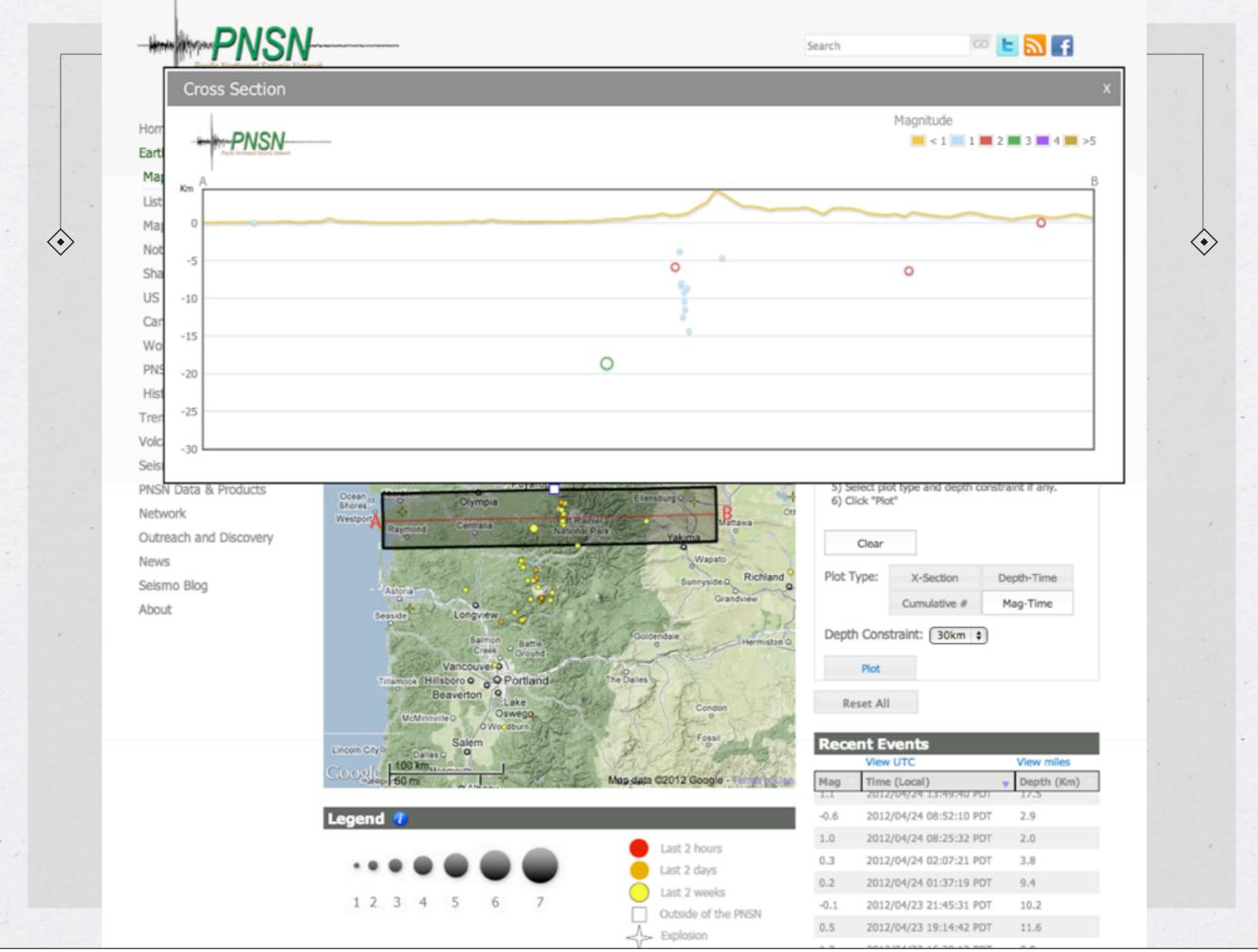
Number of Phases: 43

RMS Misfit: 0.12

Current Site Info ESS UW USGS ANSS Blog







Hanford Turmoil

- * Contract in place, now, through Sept. 2012.
- * Initial plans for 3+ staff positions (in Richland). Scaled back probably for 2 fte (1 in Richland?) to operate.
- * MSA interested in "special products" (ShakeCast, ShakeMaps).
- * Adds much fieldwork, must coordinate with BPA work.
- * Much "Hurry up and wait" involved. Learning to operate in different cultures.

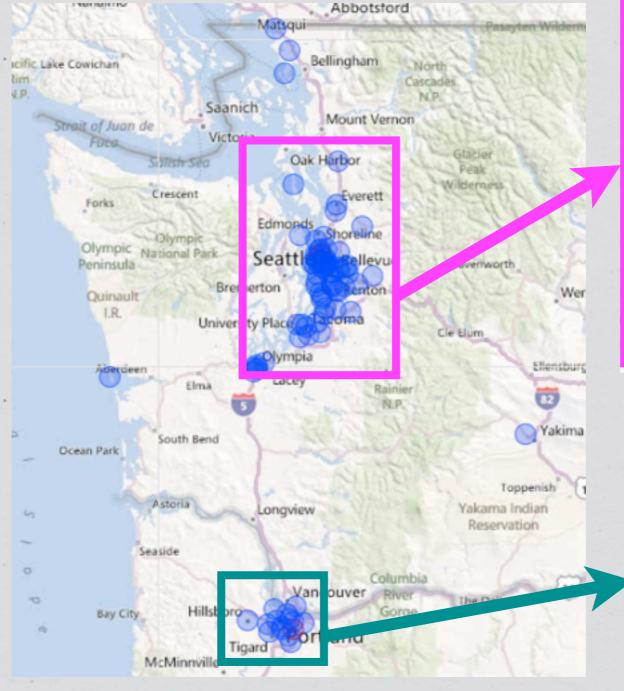
BPA Telemetry Changes

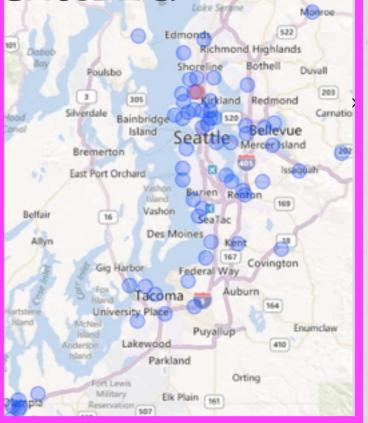
- * BPA "going digital".
- * Will provide telemetry for us, but not increased bandwidth.
- * Expensive. But we are over a barrel.
- * Queen Anne going away. Functions switched to Covington site.
- * Changes at 17 BPA facilities. A huge effort.
- * Thanks to Tom Yelin for overseeing and Pat McChesney for technical planning.

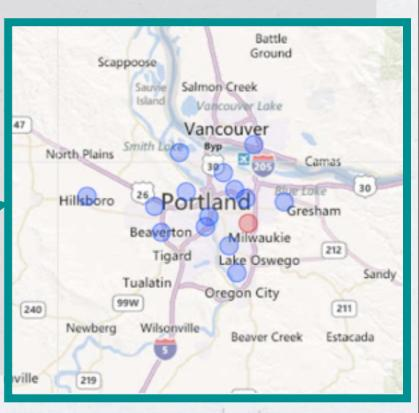
NetQuakes & NQ Portland

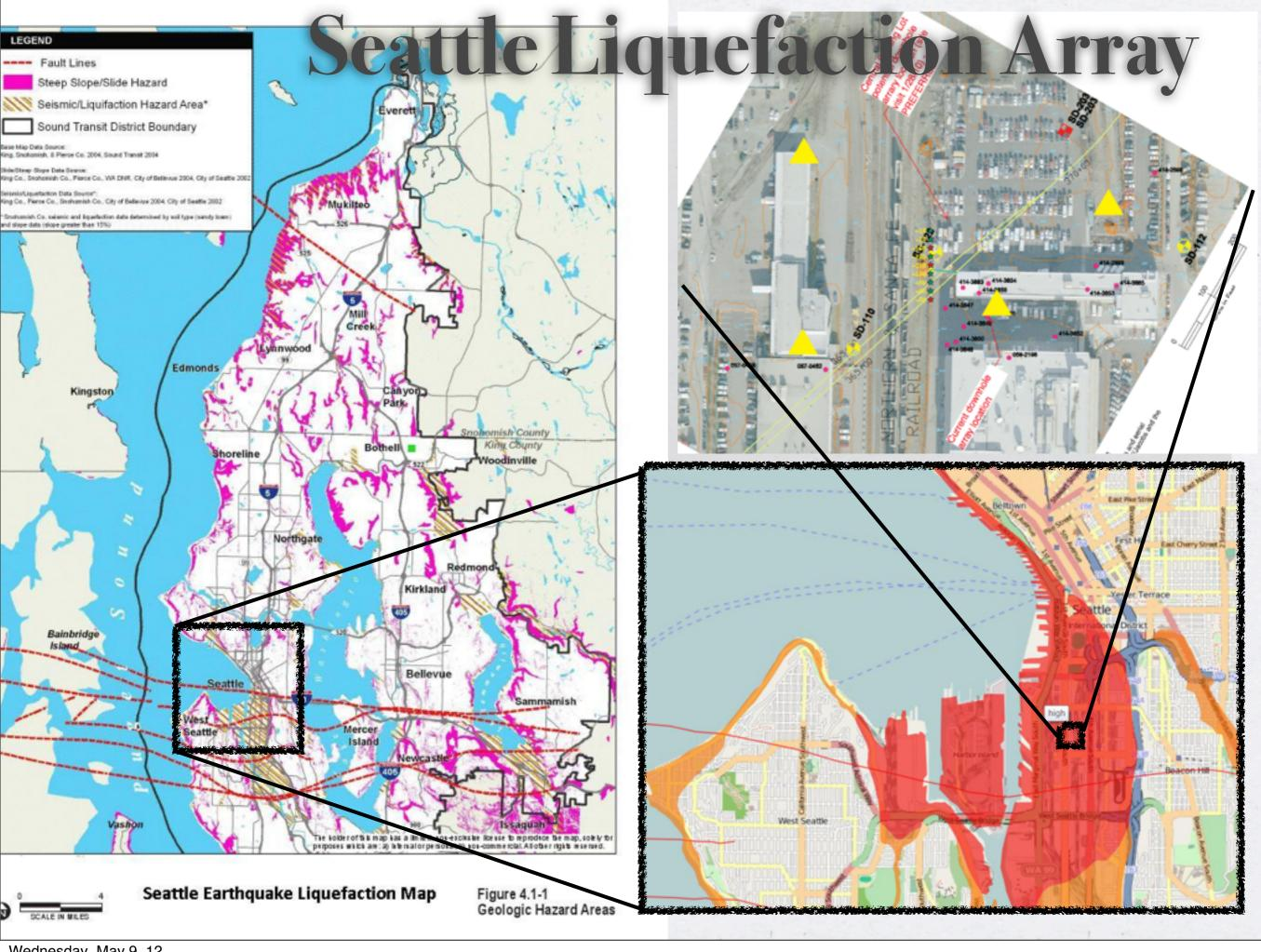
*87 deployed

* ~15 more to exhaust local supply







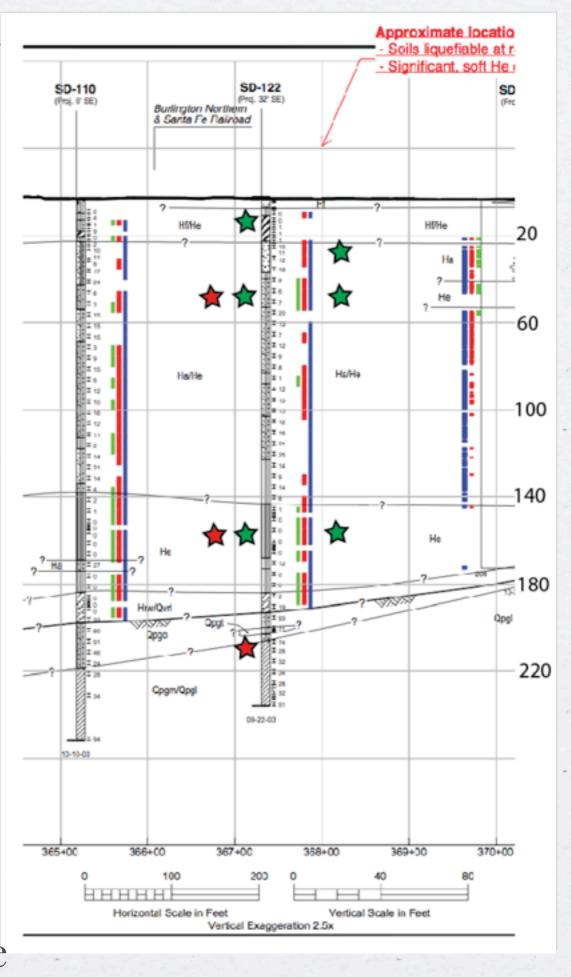


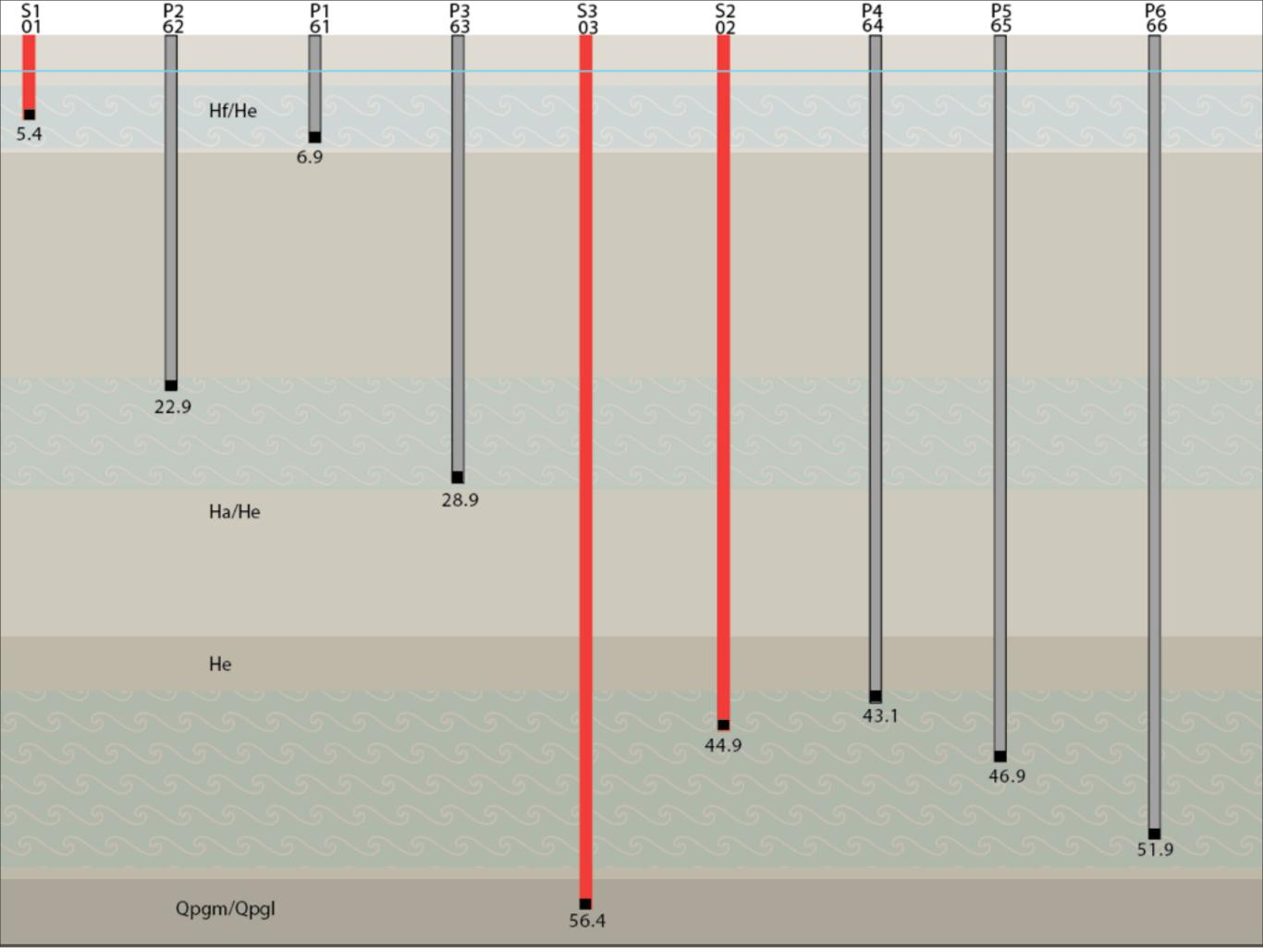
Instrumentation


- 3 downhole accelerometers
- 6 piezometers (+ 1 barometer)
- Surface accelerometer array



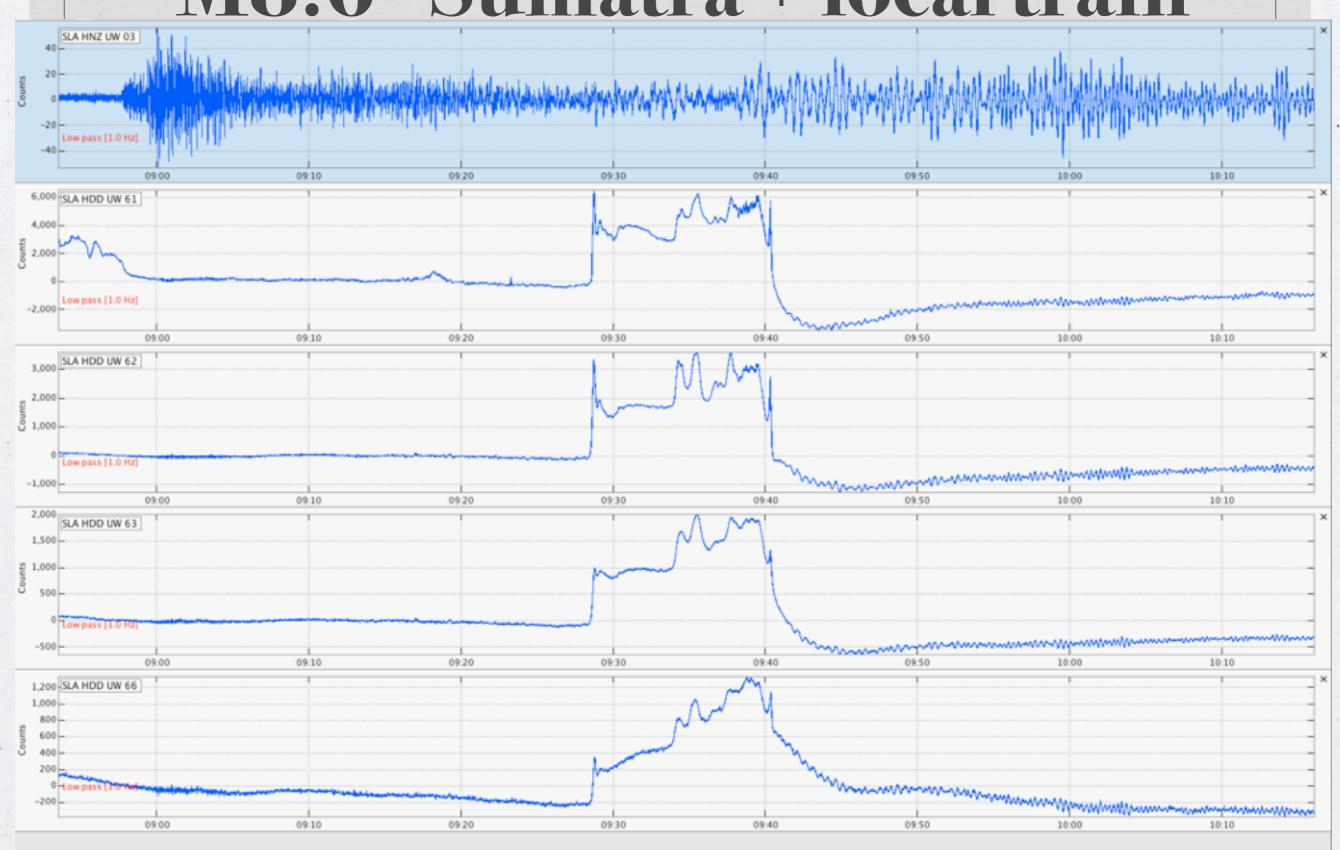
Kudos to **Tom Yelin**, Craig Weaver, Jamie Steidl, Rob Stellars, Bill Perkins, CB Crouse







M8.6 - Sumatra + local train



Next Up

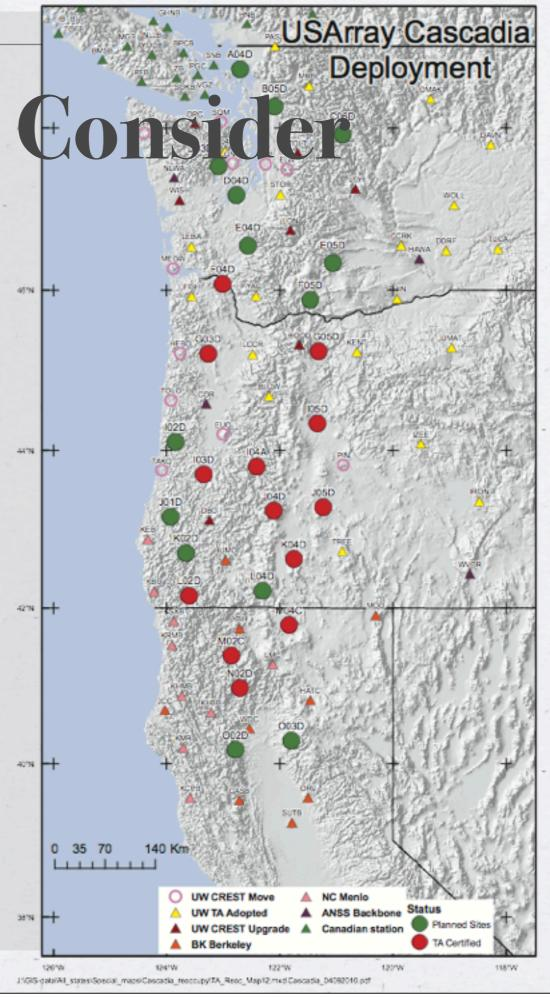
- * Deferred maintenance
 - * plus BPA work
 - * plus ARRA episensor replacements
- * RTGPS data
- * EEW stations / EEW software
- * Remaining NQ stations
- * General "tuning up" of system, back catalog
- * "Modernization" (double differences, station corrections, magnitude adjustments, moment tensors, etc.)

Some Things to Consider

- * Cascadia Initiative stations How to retain?
- * Early Warning coastal station deployment (1st 8) strategy.
- * Coordination with NEIC.

Some Things to Consider

- * Cascadia Initiative stations How to retain?
- * Early Warning coastal station deployment (1st 8) strategy.
- * Coordination with NEIC.



Some Things to Consider

- * Cascadia Initiative stations How to retain?
- * Early Warning coastal station deployment (1st 8) strategy.
- * Coordination with NEIC.

